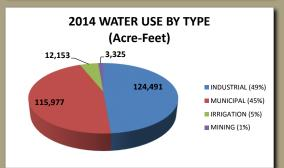
2014 WATER USE BY FIRM WATER CUSTOMERS	VOLUME (ACRE-FEET)
POSSUM KINGDOM LAKE	,
DOUBLE DIAMOND PROPERTIES, INC	525
POSSUM KINGDOM WSC	1,292
SPORTSMAN'S WORLD MUD TEXAS PARKS & WILDLIFE DEPT	133 1,119
WEST CENTRAL BRAZOS PIPELINE	404
SUBTOTAL:	3,473
BRAZOS RIVER BELOW POSSUM KINGDOM	
CARR-THOMAS RANCH PALO PINTO CO. MWD NO. 1	3 513
SUGAR TREE, INC	105
PARKER COUNTY SUD	89
SUBTOTAL:	710
LAKE GRANBURY ACTON MUNICIPAL UTILITY DISTRICT	11
BRAZOS REGIONAL PUBLIC UTILITY AGENCY	4,169
COUNTY OF SOMERVELL	234
DECORDOVA BEND ESTATES OWNERS	68
GRANBURY RECREATIONAL ASSOC GRANBURY, CITY OF	27 273
KING RANCH TURFGRASS, LP	118
LENMO INC	2,736
LSF DEVELOPMENT CORP	46
MONARCH UTILITIES I, LP PECAN PLANTATION OWNER'S ASSOC	468 238
TXU - LUMINANT ELECTRIC COMPANY	33,927
WOLF HOLLOW SERVICES, LLC	891
SUBTOTAL:	43,205
BRAZOS RIVER BELOW LAKE GRANBUI EOG RESOURCES INC. WESTERN DIV	RY 61
LAKE WHITNEY	ÜI
WHITE BLUFF PROPERTY OWNERS ASSOC	1,088
BRAZOS RIVER BELOW LAKE WHITNE	
CALPINE BOSQUE ENERGY CENTER LLC	3,506
LORENA, CITY OF MARLIN, CITY OF	118 597
SELECT ENERGY SERVICES LLC	815
NRG TEXAS, LLC	32,058
GULF COAST WATER AUTHORITY	11,208
VULCAN CONST. MATERIALS, LP SUBTOTAL:	897 49,198
LAKE AQUILLA	73,130
AQUILLA WATER SUPPLY DISTRICT	2443
CLEBURNE, CITY OF	5095
SUBTOTAL:	7,538
LAKE PROCTOR LAKE PROCTOR IRRIGATION AUTHORITY	304
UPPER LEON RIVER MUNICIPAL	2,716
SUBTOTAL:	3,020
LEON RIVER BELOW LAKE PROCTOR	
LAKE PROCTOR IRRIGATION AUTHORITY NORTH LEON RIVER IRRIGATION	771 3,208
SUBTOTAL:	3,979
LAKE BELTON	
439 WATER SUPPLY CORP	209
BELL CO. WATER CONTROL & IMPROVEMENT BLUEBONNET WATER SUPPLY CORP	30,807 2,660
GATESVILLE, CITY OF	5,479
SUBTOTAL:	39,155
LEON RIVER BELOW LAKE BELTON	0.505
TEMPLE, CITY OF WILDFLOWER COUNTRY CLUB, INC	8,636 158
SUBTOTAL:	8,794
LAKE STILLHOUSE HOLLOW	
CENTRAL TEXAS WATER SUPPLY CORP	3,883
KEMPNER WATER SUPPLY CORP	2,267
LAMPASAS, CITY OF SUBTOTAL:	1,379 7,529
LAMPASAS RIVER BELOW LAKE STILLHOUSE	
COUNTRY HARVEST	2
LAKE GEORGETOWN	0
GEORGETOWN, CITY OF ROUND ROCK, CITY OF	8,220 18,045
BRUSHY CREEK MUD	2,757
CHISHOLM TRAIL SUD	3,308
SUBTOTAL:	32,329
LAKE GRANGER EAST WILLIAMSON CO WATER	2 212
LITTLE RIVER BELOW SAN GABRIEL-LITTLE CON	3,813 NFLUENCE
ALCOA, INCROCKDALE OPERATION	2,249
LAKE LIMESTONE	
	20.000
NRG TEXAS, LLC	20,088
NRG TEXAS, LLC SLC WATER SUPPLY	80
NRG TEXAS, LLC	
NRG TEXAS, LLC SLC WATER SUPPLY TXU - LUMINANT ELECTRIC COMPANY	80 18,886 39,054
NRG TEXAS, LLC SLC WATER SUPPLY TXU - LUMINANT ELECTRIC COMPANY SUBTOTAL: NAVASOTA RIVER BELOW LAKE LIMESTO SELECT ENERGY SERVICES LLC	80 18,886 39,054 ONE
NRG TEXAS, LLC SLC WATER SUPPLY TXU - LUMINANT ELECTRIC COMPANY SUBTOTAL: NAVASOTA RIVER BELOW LAKE LIMESTO SELECT ENERGY SERVICES LLC WELLBORN SPECIAL UTILITY DISTRICT	80 18,886 39,054 ONE 244 528
NRG TEXAS, LLC SLC WATER SUPPLY TXU - LUMINANT ELECTRIC COMPANY SUBTOTAL: NAVASOTA RIVER BELOW LAKE LIMESTO SELECT ENERGY SERVICES LLC WELLBORN SPECIAL UTILITY DISTRICT SUBTOTAL:	80 18,886 39,054 ONE
NRG TEXAS, LLC SLC WATER SUPPLY TXU - LUMINANT ELECTRIC COMPANY SUBTOTAL: NAVASOTA RIVER BELOW LAKE LIMESTO SELECT ENERGY SERVICES LLC WELLBORN SPECIAL UTILITY DISTRICT	80 18,886 39,054 ONE 244 528

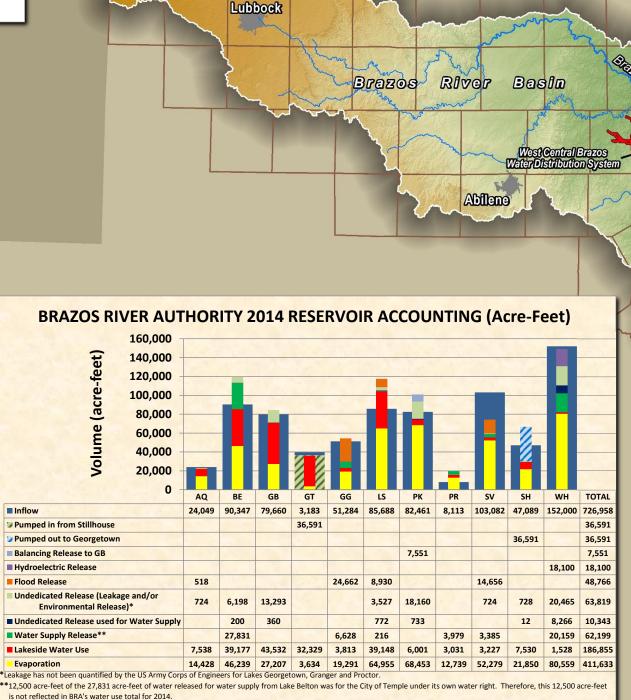
Brazos River Authority 2014 Customer Water Use and Reservoir Accounting Summary

2014 TOTAL WATER USE 255,946 Acre-Feet

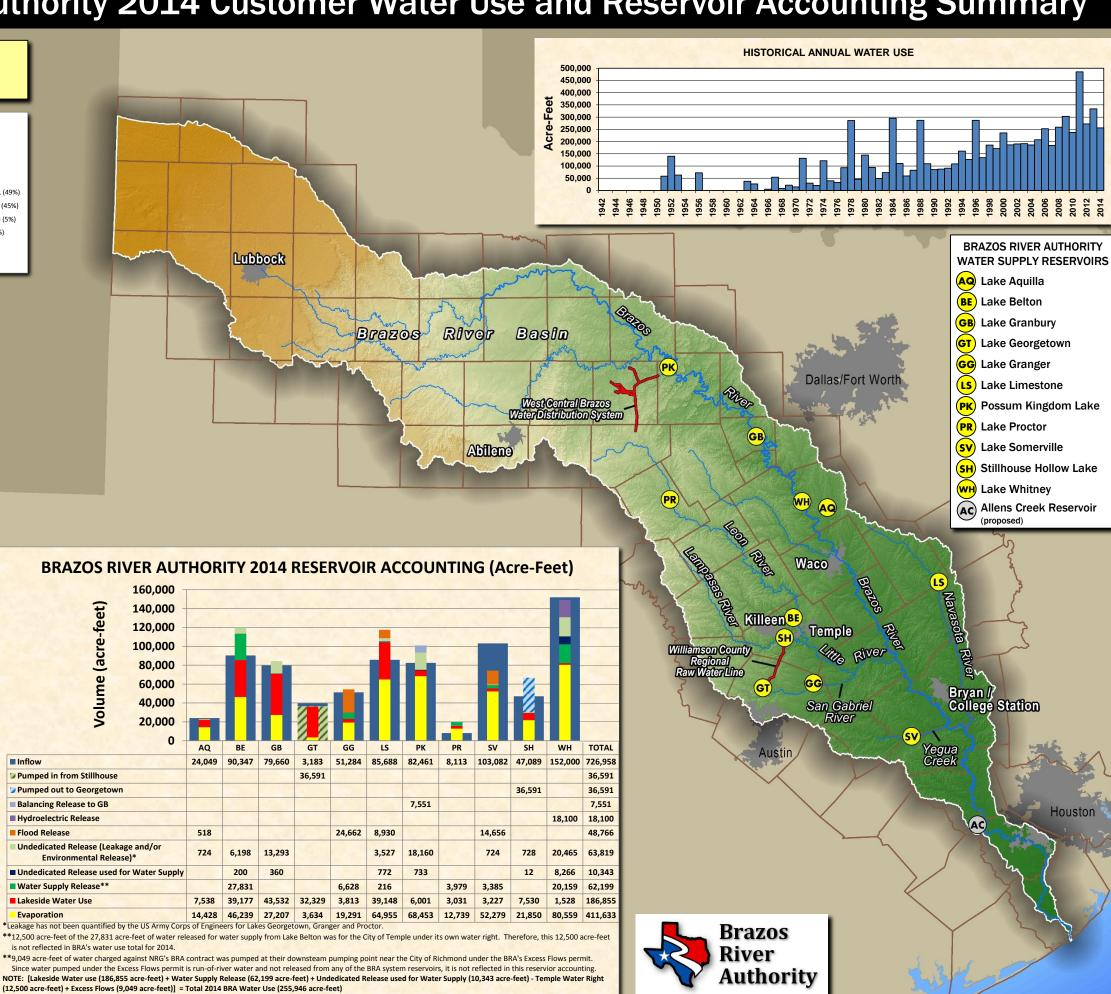


2014 WATER USE BY INTERRUPTIBLE AND

BR AT POSSUM KINGDOM, LTD DAVID ANDREWS 0.2 JAMES MARQUIS LAKESIDE LOCAL USE VERITAS ENERGY, LLC WEST CENTRAL BRAZOS PIPELINE 226 SUBTOTAL: 252 BRAZOS RIVER BELOW POSSUM KINGDOM LAKE BRIGADIER OPERATING CO, LLC 7 FORTUNE BEND RIVER RANCH 0.2 VERITAS ENERGY, LLC 40 JAMES BROWN BEND RIVER RANCH 1.2 LAKE GRANBURY LAKESIDE LOCAL USE 1.2 LAKE GRANBURY LAKESIDE LOCAL USE 2.2 LAKE GRANBURY LAKESIDE LOCAL USE 2.3 LAKE WHITNEY DOUBLE DIAMOND PROPERTIES, INC 4.7 LAKE WHITNEY DOUBLE DIAMOND PROPERTIES, INC 4.7 LAKESIDE LOCAL USE 1.3	6 8
JAMES MARQUIS LAKESIDE LOCAL USE VERITAS ENERGY, LLC VEST CENTRAL BRAZOS PIPELINE SUBTOTAL: BRAZOS RIVER BELOW POSSUM KINGDOM LAKE BRIGADIER OPERATING CO, LLC 7 FORTUNE BEND RIVER RANCH 0.2 VERITAS ENERGY, LLC 66 WACO BEND RANCH, LTD 4 J&J LAND & LIVESTOCK CO 50 SUBTOTAL: LAKE GRANBURY LAKESIDE LOCAL USE BRAZOS RIVER BELOW LAKE GRANBURY INGRAM CONCRETE LLC 86 LATTIMORE MATERIALS LOWELL UNDERWOOD 7 SUBTOTAL: 29 LAKE WHITNEY DOUBLE DIAMOND PROPERTIES, INC 427 LAKE WHITNEY DOUBLE DIAMOND PROPERTIES, INC 427 LAKESIDE LOCAL USE 13	6 8
LAKESIDE LOCAL USE VERITAS ENERGY, LLC WEST CENTRAL BRAZOS PIPELINE SUBTOTAL: 2,52 BRAZOS RIVER BELOW POSSUM KINGDOM LAKE BRIGADIER OPERATING CO, LLC 7 FORTUNE BEND RIVER RANCH 0,2 VERITAS ENERGY, LLC 6 WACO BEND RANCH, LTD 4 J&J LAND & LIVESTOCK CO 6 SUBTOTAL: 23 LAKE GRANBURY LAKE GRANBURY INGRAM CONCRETE LLC BRAZOS RIVER BELOW LAKE GRANBURY INGRAM CONCRETE LLC & LATTIMORE MATERIALS LOWELL UNDERWOOD 7 SUBTOTAL: 29 LAKE WHITNEY DOUBLE DIAMOND PROPERTIES, INC 427 LAKESIDE LOCAL USE 13	7 ! 6 8
VERITAS ENERGY, LLC WEST CENTRAL BRAZOS PIPELINE 226 SUBTOTAL: 252 BRAZOS RIVER BELOW POSSUM KINGDOM LAKE BRIGADIER OPERATING CO, LLC 7 FORTUNE BEND RIVER RANCH 0.2 VERITAS ENERGY, LLC 6 WACO BEND RANCH, LTD 18J LAND & LIVESTOCK CO 6 SUBTOTAL: 23 LAKE GRANBURY LAKE GRANBURY INGRAM CONCRETE LLC 86 LATTIMORE MATERIALS 200 LATTIMORE MATERIALS 200 LOWELL UNDERWOOD 7 SUBTOTAL: 200 LAKE WHITNEY DOUBLE DIAMOND PROPERTIES, INC 427 LAKESIDE LOCAL USE 13	6 8
WEST CENTRAL BRAZOS PIPELINE SUBTOTAL: BRAZOS RIVER BELOW POSSUM KINGDOM LAKE BRIGADIER OPERATING CO, LLC 7 ORTUNE BEND RIVER RANCH VERITAS ENERGY, LLC 6 WACO BEND RANCH, LTD J&J LAND & LIVESTOCK CO 6 SUBTOTAL: LAKE GRANBURY LAKE GRANBURY LAKESIDE LOCAL USE BRAZOS RIVER BELOW LAKE GRANBURY INGRAM CONCRETE LLC ACTION OF THE CONCRETE LLC LATTIMORE MATERIALS LOWELL UNDERWOOD 7 SUBTOTAL: LAKE WHITNEY DOUBLE DIAMOND PROPERTIES, INC 427 LAKESIDE LOCAL USE 13	8
SUBTOTAL: 2,52 BRAZOS RIVER BELOW POSSUM KINGDOM LAKE BRIGADIER OPERATING CO, LLC 7 FORTUNE BEND RIVER RANCH 0.2 VERITAS ENERGY, LLC 6 WACO BEND RANCH, LTD 4 J&J LAND & LIVESTOCK CO 66 SUBTOTAL: 23 LAKE GRANBURY LAKE GRANBURY LAKESIDE LOCAL USE 327 BRAZOS RIVER BELOW LAKE GRANBURY INGRAM CONCRETE LLC 86 LATTIMORE MATERIALS 206 LATTIMORE MATERIALS 206 LOWLL UNDERWOOD 7 SUBTOTAL: 295 LAKE WHITNEY DOUBLE DIAMOND PROPERTIES, INC 427 LAKESIDE LOCAL USE 13	
BRAZOS RIVER BELOW POSSUM KINGDOM LAKE BRIGADIER OPERATING CO, LLC 7 FORTUNE BEND RIVER RANCH 0.2 VERITAS ENERGY, LLC 66 VERITAS ENERGY, LLC 66 SUBTOTAL: 23 LAKE GRANBURY LAKESIDE LOCAL USE 327 BRAZOS RIVER BELOW LAKE GRANBURY INGRAM CONCRETE LLC 86 LATTIMORE MATERIALS 206 LOWELL UNDERWOOD 7 SUBTOTAL: 295 LAKE WHITNEY DOUBLE DIAMOND PROPERTIES, INC 427 LAKESIDE LOCAL USE 13	
BRIGADIER OPERATING CO, LLC 7 FORTUNE BEND RIVER RANCH 0.2 VERITAS ENERGY, LLC 6 WACO BEND RANCH, LTD 4 J&J LAND & LIVESTOCK CO 6 SUBTOTAL: 23 LAKE GRANBURY LAKESIDE LOCAL USE 327 BRAZOS RIVER BELOW LAKE GRANBURY INGRAM CONCRETE LLC 86 LATTIMORE MATERIALS 206 LOWELL UNDERWOOD 7 SUBTOTAL: 295 LAKE WHITNEY DOUBLE DIAMOND PROPERTIES, INC 427 LAKESIDE LOCAL USE 13	
FORTUNE BEND RIVER RANCH VERITAS ENERGY, LLC WACO BEND RANCH, LTD J&J LAND & LIVESTOCK CO SUBTOTAL: LAKE GRANBURY LAKE GRANBURY LAKESIDE LOCAL USE BRAZOS RIVER BELOW LAKE GRANBURY INGRAM CONCRETE LLC LATTIMORE MATERIALS LOWELL UNDERWOOD 7 SUBTOTAL: LAKE WHITNEY DOUBLE DIAMOND PROPERTIES, INC 427 LAKESIDE LOCAL USE 13	
VERITAS ENERGY, LLC 6 WACO BEND RANCH, LTD 4 18J LAND & LIVESTOCK CO 6 SUBTOTAL: 23 LAKE GRANBURY LAKE GRANBURY LAKESIDE LOCAL USE 327 BRAZOS RIVER BELOW LAKE GRANBURY INGRAM CONCRETE LLC 86 LATTIMORE MATERIALS 206 LOWELL UNDERWOOD 7 SUBTOTAL: 295 LAKE WHITNEY DOUBLE DIAMOND PROPERTIES, INC 427 LAKESIDE LOCAL USE 13	
WACO BEND RANCH, LTD 4 J&J LAND & LIVESTOCK CO 6 SUBTOTAL: 23 LAKE GRANBURY LAKESIDE LOCAL USE 87 BRAZOS RIVER BELOW LAKE GRANBURY INGRAM CONCRETE LLC 86 LATTIMORE MATERIALS 206 LOWELL UNDERWOOD 7 SUBTOTAL: 295 LAKE WHITNEY DOUBLE DIAMOND PROPERTIES, INC 427 LAKESIDE LOCAL USE 13	,
J&J LAND & LIVESTOCK CO SUBTOTAL: LAKE GRANBURY LAKESIDE LOCAL USE BRAZOS RIVER BELOW LAKE GRANBURY INGRAM CONCRETE LLC LATTIMORE MATERIALS LOWELL UNDERWOOD TO SUBTOTAL: LAKE WHITNEY DOUBLE DIAMOND PROPERTIES, INC LAKESIDE LOCAL USE 13	
SUBTOTAL: 23 LAKE GRANBURY LAKESIDE LOCAL USE 32 BRAZOS RIVER BELOW LAKE GRANBURY INGRAM CONCRETE LLC 86 LATTIMORE MATERIALS 206 LOWELL UNDERWOOD 77 SUBTOTAL: 295 LAKE WHITNEY DOUBLE DIAMOND PROPERTIES, INC 427 LAKESIDE LOCAL USE 32	,
LAKE GRANBURY LAKESIDE LOCAL USE 327 BRAZOS RIVER BELOW LAKE GRANBURY INGRAM CONCRETE LLC 86 LATTIMORE MATERIALS 206 LOWELL UNDERWOOD 77 SUBTOTAL: 299 LAKE WHITNEY DOUBLE DIAMOND PROPERTIES, INC 427 LAKESIDE LOCAL USE 13	i
LAKESIDE LOCAL USE BRAZOS RIVER BELOW LAKE GRANBURY INGRAM CONCRETE LLC LATTIMORE MATERIALS LOWELL UNDERWOOD 7 SUBTOTAL: 299 LAKE WHITNEY DOUBLE DIAMOND PROPERTIES, INC LAKESIDE LOCAL USE 13	7
BRAZOS RIVER BELOW LAKE GRANBURY INGRAM CONCRETE LLC 86 LATTIMORE MATERIALS 206 LOWELL UNDERWOOD 7 SUBTOTAL: 299 LAKE WHITNEY DOUBLE DIAMOND PROPERTIES, INC 427 LAKESIDE LOCAL USE 13	7
INGRAM CONCRETE LLC 86 LATTIMORE MATERIALS 206 LOWELL UNDERWOOD 7 SUBTOTAL: 295 LAKE WHITNEY DOUBLE DIAMOND PROPERTIES, INC 427 LAKESIDE LOCAL USE 13	
LATTIMORE MATERIALS 206 LOWELL UNDERWOOD 7 SUBTOTAL: 295 LAKE WHITNEY DOUBLE DIAMOND PROPERTIES, INC 427 LAKESIDE LOCAL USE 13	
LOWELL UNDERWOOD 7 SUBTOTAL: 299 LAKE WHITNEY DOUBLE DIAMOND PROPERTIES, INC 427 LAKESIDE LOCAL USE 13	
SUBTOTAL: 299 LAKE WHITNEY DOUBLE DIAMOND PROPERTIES, INC 427 LAKESIDE LOCAL USE 13	;
LAKE WHITNEY DOUBLE DIAMOND PROPERTIES, INC 427 LAKESIDE LOCAL USE 13	
DOUBLE DIAMOND PROPERTIES, INC 427 LAKESIDE LOCAL USE 13)
LAKESIDE LOCAL USE 13	
	,
SUBTOTAL: 440)
BRAZOS RIVER BELOW LAKE WHITNEY	
CHARLES R. MATTHEWS 10	
JAMES K. BOYD 6	
STEVE BAUGH 0.04	1
W. T. HELBERT FAMILY TRUST 255	,
BIG CREEK CONSTRUCTION 0.2	
CLIFF SKILES 495	,
HORIZON TURF GRASS, INC 505	,
3-D FARMS 148	3
BRAZOS FARMS LTD, INC 46	
ANADARKO PETROLEUM CORPORATION 32	
KNIFE RIVER CORPORATION 105	,
JAMES CONSTRUCTION GROUP, LLC 1	
CREEKSIDE NURSERY, LLC 76	
VULCAN CONST. MATERIALS, LP 500)
DOW PIPELINE COMPANY 617	,
HPCP INVESTMENTS LLC 155	j
SUBTOTAL: 2,95	1
LAKE PROCTOR	
LAKESIDE LOCAL USE 0.4	
SEARS BROTHERS 11	
SUBTOTAL: 12	
LAKE BELTON	
LAKESIDE LOCAL USE 22	
LEON RIVER BELOW LAKE BELTON	
CRAIG WHEELER 4	
STRASBURGER ENTERPRISE 39 SUBTOTAL: 42	
***:*::::::::::::::::::::::::::::::::::	
LAKE STILLHOUSE HOLLOW LAKESIDE LOCAL USE 1	
<u> </u>	,
LAMPASAS RIVER BELOW LAKE STILLHOUSE HOLLOW APEC-TEXAS, INC. 1	
APEC-TEXAS, INC 1	
THOMAS LOVELACE 9	
THOMAS LOVELACE 9 SUBTOTAL: 10	
THOMAS LOVELACE 9	



(12,500 acre-feet) + Excess Flows (9,049 acre-feet)] = Total 2014 BRA Water Use (255,946 acre-feet)



Data source: Brazos River Authority, 2015